UNIVERSITY OF CAMBRIDGE INTERNATIONAL EXAMINATIONS International General Certificate of Secondary Education

MARK SCHEME for the October/November 2007 question paper

0460 GEOGRAPHY

0460/02

Paper 2, maximum raw mark 60

This mark scheme is published as an aid to teachers and candidates, to indicate the requirements of the examination. It shows the basis on which Examiners were instructed to award marks. It does not indicate the details of the discussions that took place at an Examiners' meeting before marking began.

All Examiners are instructed that alternative correct answers and unexpected approaches in candidates' scripts must be given marks that fairly reflect the relevant knowledge and skills demonstrated.

Mark schemes must be read in conjunction with the question papers and the report on the examination.

• CIE will not enter into discussions or correspondence in connection with these mark schemes.

CIE is publishing the mark schemes for the October/November 2007 question papers for most IGCSE, GCE Advanced Level and Advanced Subsidiary Level syllabuses and some Ordinary Level syllabuses.



	Page 2	2	Mark Scheme	Syllabus	Paper
			IGCSE – October/November 2007	0460	02
1	(a) (i)	mote casi Victe Zam gam piste rifle view natio			[3]
		park	alone = 0		
	(ii)	railw	e/tarred road/roads focus on Victoria Falls, vay/station/rails located, odrome/landing area/Sprayview.		[3]
	(b) (i)	inter	rnational (boundary).		[1]
	(ii)	narr up te tribu jagg NW rapie	ding/zigzag, row/narrow floor, o 500m wide, utaries, jed/gullies, – SE course, ds, h/vegetation.		[2]
	(iii)	17 –	- 22(km)		[1]
	(iv)	mov	eat/move back, /e upstream/headwards, /e northwards.		[1]
	(c) (i)	Mor	ition of embankment, (five options) e than one given and two are wrong = 0 I with cutting separately		[1]
	(ii)	posi	ition of cutting, (one option)		[1]
	()	noci	ition of road bridge (one option)		

(iii) position of road bridge, (one option)

Page 3	Mark Scheme	Syllabus	Paper
	IGCSE – October/November 2007	0460	02

Whole extent of feature not needed.

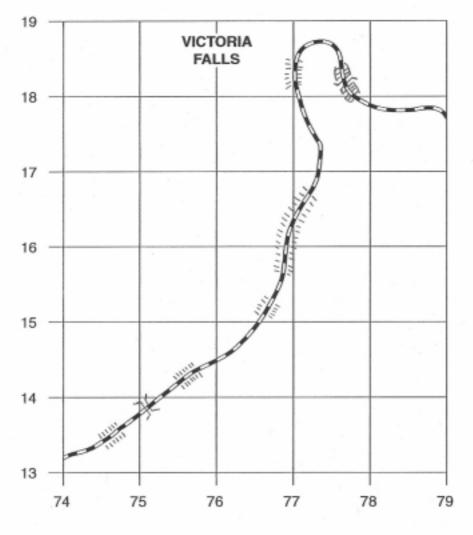


Fig. 1

1

Page 4		Mark Scheme	Syllabus	Paper
		IGCSE – October/November 2007	0460	02
(d) (i)	B correct,			
	P correct,			
	^			

S correct, D correct.

More than one given and one is wrong = 0

(ii) Arrow pointing east.

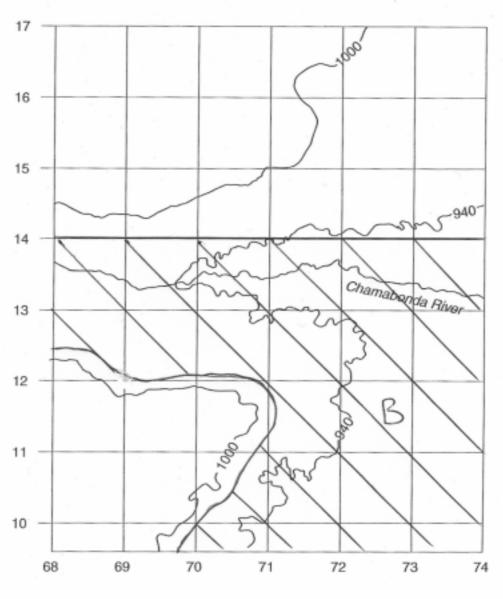


Fig. 2

[4]

1

Page 5	Mark Scheme	Syllabus	Paper
	IGCSE – October/November 2007	0460	02

PMT

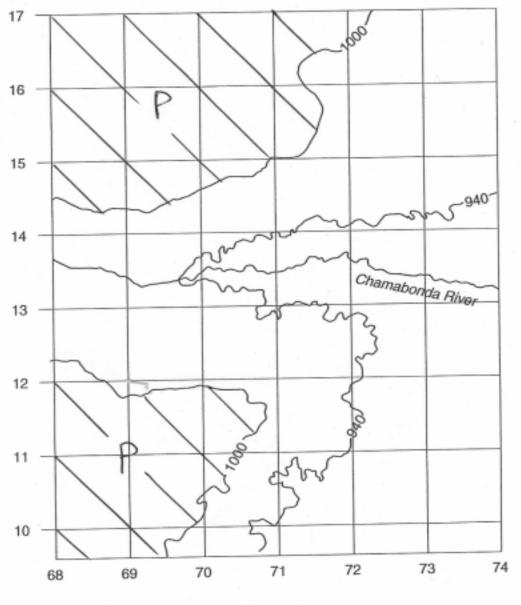


Fig. 2

Page 6	Mark Scheme	Syllabus	Paper
	IGCSE – October/November 2007	0460	02

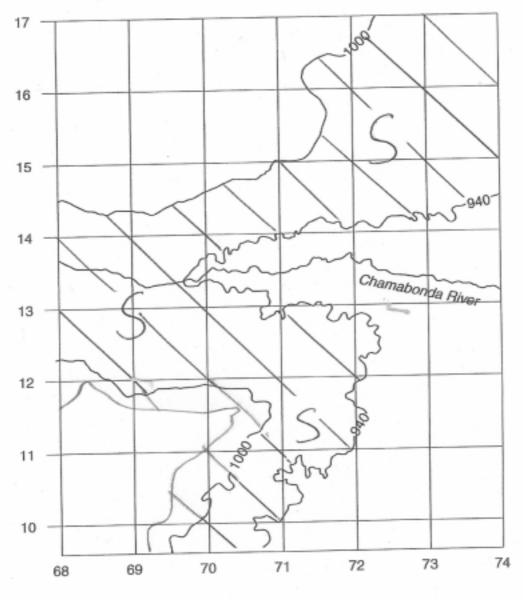


Fig. 2

Page 7	Mark Scheme	Syllabus	Paper
_	IGCSE – October/November 2007	0460	02

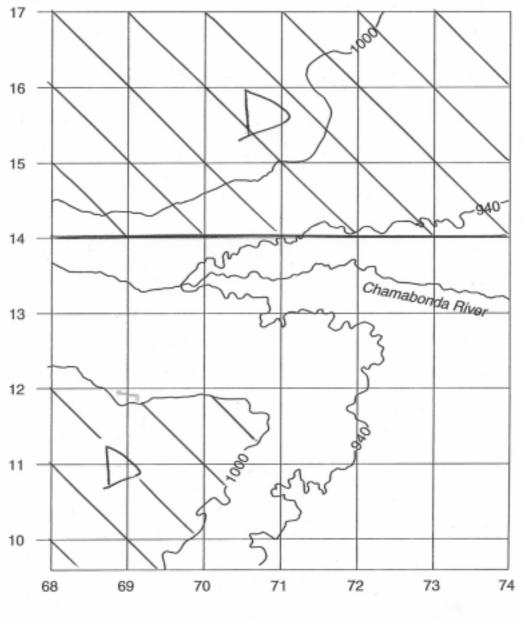


Fig. 2

(e) 786184

[1]

PMT

Page 8	Mark Scheme	Syllabus	Paper
	IGCSE – October/November 2007	0460	02
(a) (i) Vos	tok		[′
(ii) Aug	just		[1
(iii) –67	.5 to −68(°C),		[
(b) Correct	shading between 3000m and 4000m.		[
	and Halley, - 4000m tolerance,		[
(d) high alti	tude		I
(a) (i) noo			

- 3 (a) (i) position of flood plain
 - (ii) position of spur
 - (iii) position of plateau

[3]

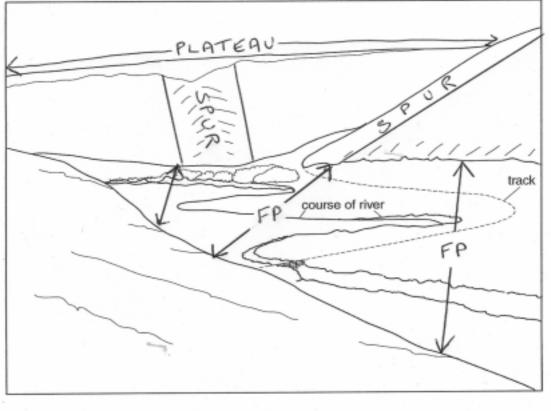


Fig. 5

Page 9		Mark Scheme	Syllabus	Paper
		IGCSE – October/November 2007	0460	02
(b)	mea rive tribu stee gen rive graa scru flow	/gentle land (flood plain or plateau), anders (river), er cliff/slip-off slope, utary valley/valley confluence, ep sides/steep slopes, ntle slope in foreground/on left/located, er incised/not visible,		
		-		
(a)	(i)	park/recreation area flooded, industrial area flooded, small area of residential flooded.		
	(ii)	most of residential area flooded, CBD cut off/town cut in two.		
	(iii)	all flooded, CBD flooded.		
		Reserve one mark for each of (i), (ii) and (iii).		
(b)	(i)	F in park area		
		More than one and one is wrong = 0 (ignore letter	s outside town) 1	
	(ii)	park is low value land, protect industrial area, industrial area has high economic value/jobs etc, protect residential area.		

[1]

(c) global warming/ice caps melting

Pag	je 10	Mark Scheme	Syllabus	Paper
		IGCSE – October/November 2007	0460	02
(a)	(i) Sing	apore		[1]
	(ii) Toky	/0		[1]
	(iii) New	y York		[1]
(b)	Europe l	ower fuel consumption/Australia higher fuel consu	mption,	
		nigher pop. density/Australia lower pop. density, arger differences in pop.density/Australia small dif	ferences.	
		gnificant figures to show a difference = 1,		
		rope 11 – 18		
		stralia 25 – 33 on density: Europe 25 – 78		
		Australia 10 – 19 (units not necessary)	
		ope less than 20 Australia more than 20 on density: Europe more than 20 Australia less tha	n 20.	
	Reserve	one mark for fuel consumption and one mark for p	oopulation density.	[3]
(c)	size/fuel cost of fu use of/av lifestyle/d	es in layout/commuting distances within cities, efficiency of cars, uel, /ailability of public transport/trains/trams/types of tr cycling/walking,	ansport used,	
	amount of	e/state of economy, of car ownership, ent policies.		[2

	Page 1	1	Mark Scheme	Syllabus	Paper
			IGCSE – October/November 2007	0460	02
6	(a) (i)	70(%	6)		[1]
	(ii)		able weather, ine in quality of agricultural land.		[1]
	(iii)		e are wealth, e used in cultural activities.		[1]
	(iv)	cattle	e cause reduction in quality of <u>grazing</u> /to improve o e cause erosion/to prevent erosion, e use water resources/to conserve water resources		[1]
	(b) (i)		chart/bar graph/ divided bar graph, ect sketch.		
		(line	graph = 0)		[2]
	(ii)		graph/bar graph (if not in (i)) ect sketch,		
		(pie	graph, divided bar = 0)		
		Allow	w unlabelled sketches. w correct sketches unless axes are clearly for the v ect figures and shape of graph not necessary.	vrong feature.	[2]